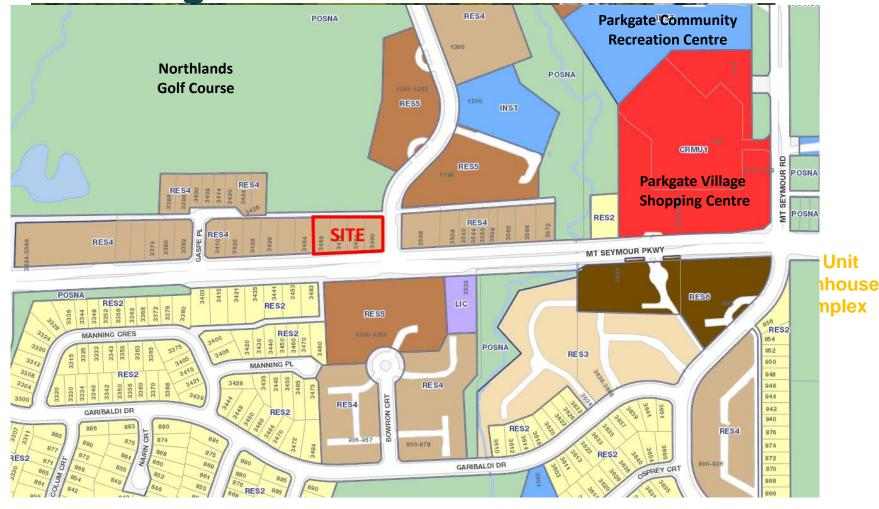
3468, 3472, 3484, & 3490 Mt Seymour Pkwy. Public Hearing – June 26, 2018





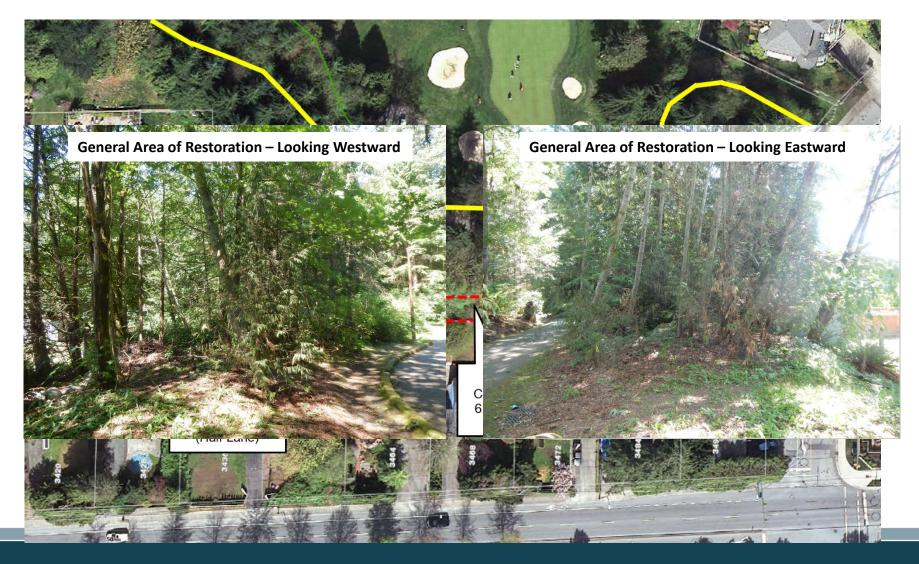


Policy Context & Surrounding Uses





Lane Construction

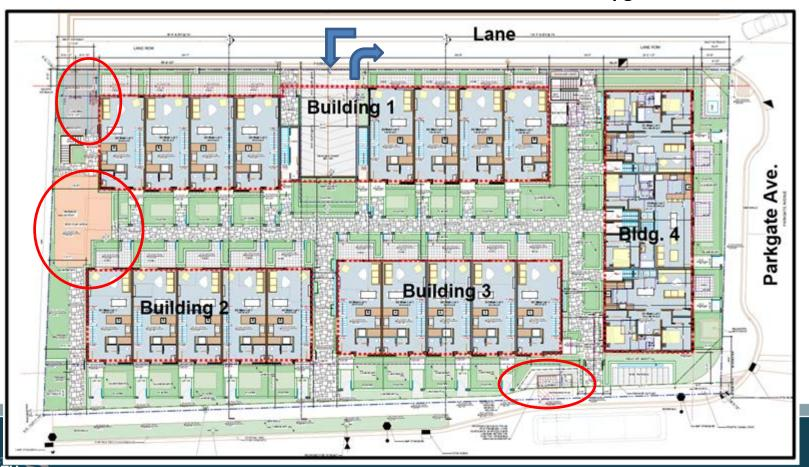




Application Details

- 27 townhouses within separate 4 buildings
- Underground Parkade
- Floor space ratio of 1.2 and buildings three storeys tall with rooftop decks
- 52 parking stalls including 6 visitor stalls

- Rear Lane Loading & Drop-off stall off lane
- Shared Courtyard & outdoor play area
- Housing for families, "missing middle"
 & downsizers
- Various offsite upgrades Covered Bus Stop



Building Design











Public Input/Timeline

- Facilitated Public Information Meeting held July 19, 2017 40 people attended
- Application was supported by the ADP on October 11, 2017
- Design modified to address staff and ADP comments
 - Improved "corner" architecture at Parkgate Avenue and Mt. Seymour Parkway
 - Refined primary entrances from Mt. Seymour Parkway
 - Enhanced communal areas on-site
 - Integrated a covered bus shelter along Mt. Seymour Parkway



Project Compliance

- OCP policies regarding housing form, density and general provisions
- Development Permit Area Guidelines
- Strata Rental Protection Policy
- Accessible Design Policy
- Construction Management Best Practices
- "Green Building" Step 3 of the Step Code
- Community Amenity Contribution \$533,979
- OCP Housing Policies Housing Alternatives & Village Development





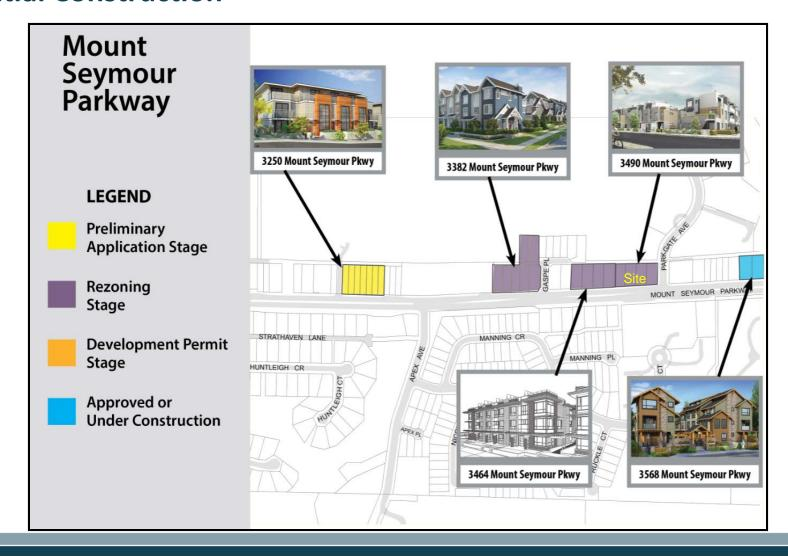
Thank You





View from Mt. Seymour Pkwy.

Surrounding Architecture & Potential Construction





Plans, Policies and Guidelines

Project measured against:

- Official Community Plan;
- Development Permit Areas

