Transportation Update: Highway 1 Traffic Patterns

February 23, 2015

Highway 1 Back-ups?

- Preliminary answers
 - Patterns
 - Possible causes
- MOTI review



- Improvement Plans
 - District Transportation Plan Strategies

4:00 pm January 13th, 2015

Queue back to Westview Avenue



Facing East, Lonsdale Avenue



Facing West ,Lonsdale Avenue

...but the Bridge is clear

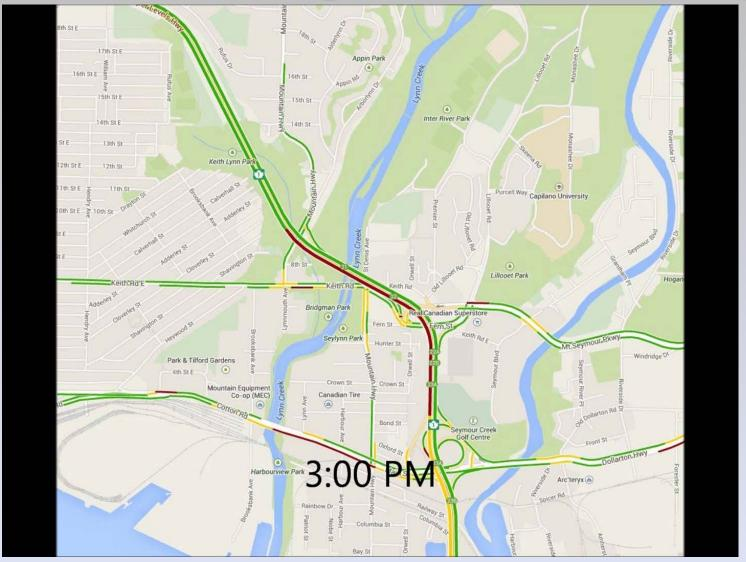


Facing South, Lillooet Road



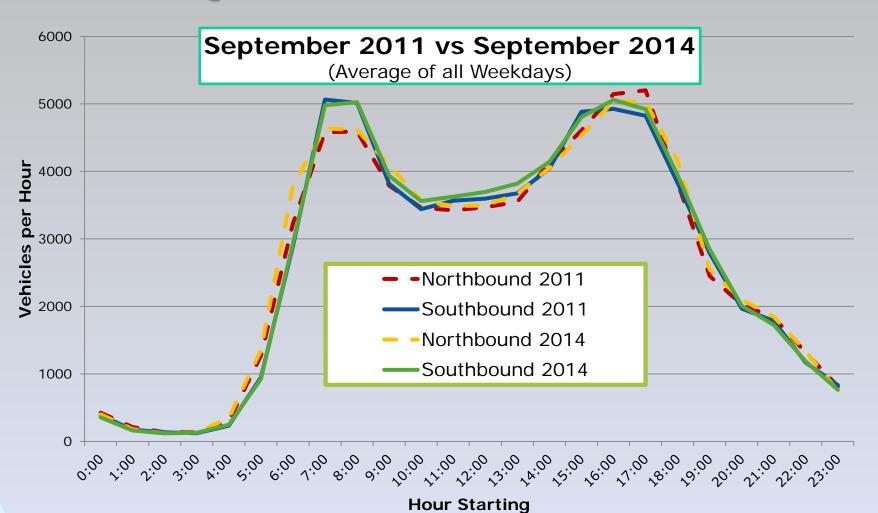
Facing South, 2nd Narrows

Queue forming - 3:00 to 3:30 pm

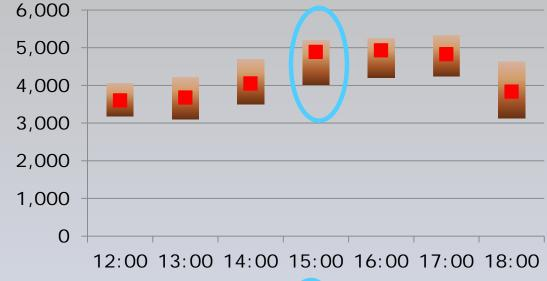


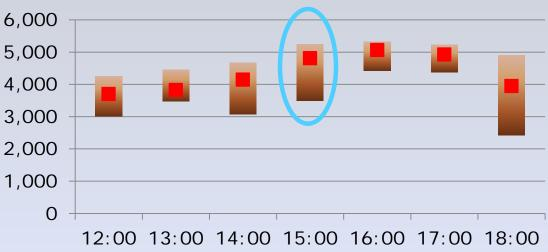
Thursday, February 12, 2015

Hourly Volumes Similar



Range of Traffic (Southbound) September Examples – Weekdays Only



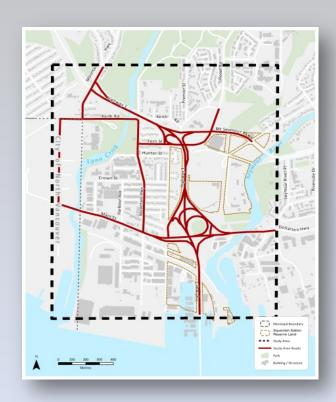


Ministry's Highway Operations Review

 1st Phase is to identify current problem locations and types

Schedule

- Started February 2015
- Update planned April 2015
- Completion expected June 2015



What causes congestion?

- Larger vehicles
- Narrow lanes
- No side clearance
- Ramps too close
- Irregular drivers

- Weather
- Rolling terrain
- Peaking
- Incidents





Strategies might include

- Physical changes
- Ramp metering
- Changeable message signs
- Improved incident response




DNV 2012 Transportation Plan

Key challenges then are the same now:

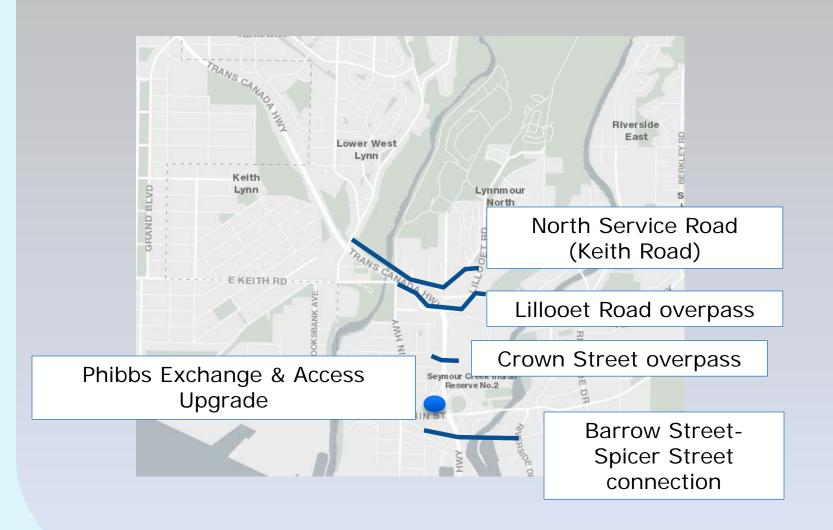
- Highway 1 bisects the District
- Lack of road connectivity (alternative routes)
- Lack of east-west routes
- Congestion around bridgeheads

Strategies in the Plan include:

- Lower Lynn Interchanges
- North Service Road
- Barrow-Spicer Connector
- Seymour Boulevard extension
- Pedestrian/Cycling Crossings (highway, creeks)



East-West connections planned



Update on Interchanges

November 2014 funding announcement





Thank you

